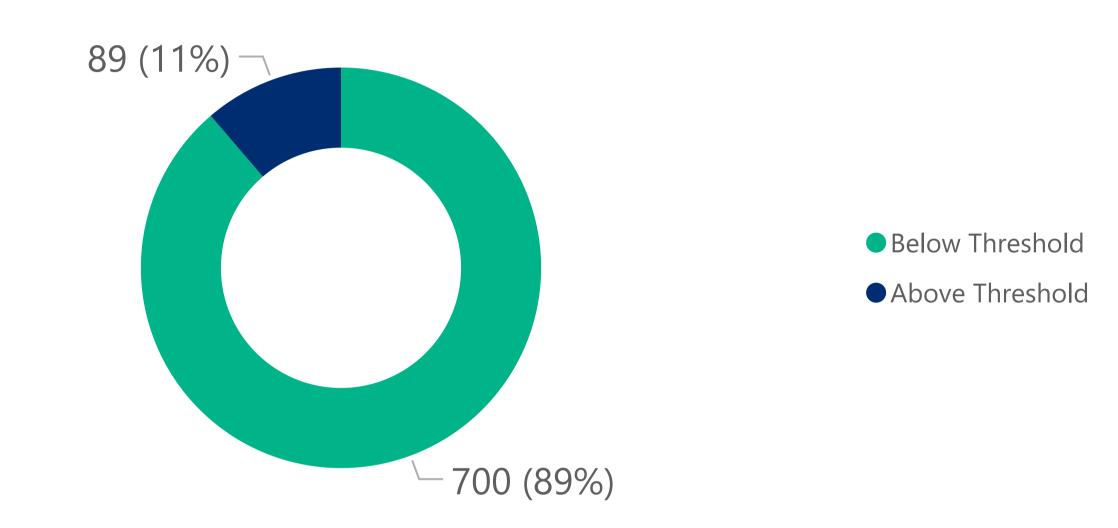
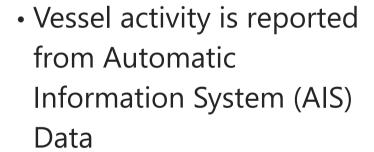
Voluntary Vessel Speed Reduction Program Participation Summary Report Jan 1, 2023-Dec 31, 2023

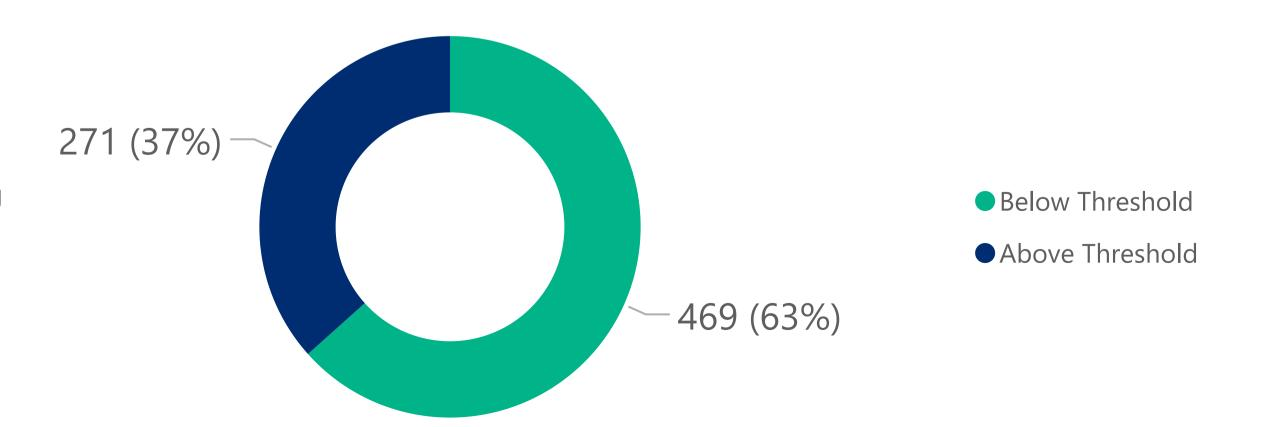






 Data reflects commercial ocean going vessels calling at Tenth Avenue Marine Terminal, National City Marine Terminal, and Broadway and B-Street cruise terminal

Voluntary Vessel Participation: 40nm VSR Zone, Avg Speed



Select Year & Quarter for Report	
Select all	
∨ □ 2017	
∨ □ 2018	
∨ □ 2019	
✓ 2020	
∨ □ 2021	
∨ □ 2022	
✓ 2023	
∨	

Participation Threshold Values			
Vessel_Type_Simple	Speed Metric	Threshold	
Cargo	Avg Speed	12.00	
Cruise Ship	Avg Speed	15.00	

Trips without Data			
VSR Zone	Missing Data		
20		48	
40		92	

Voluntary VSR Program Percent Participation by Year

Speed Metric

Avg Speed

Max Speed

VSR Zone • 20 • 40

